Sea-ice buoy deployments during ANT-XXIX/6 & ANT-XXIX/9

Sandra Schwegmann¹, Marcel Nicolaus¹, Giulia Castellani¹, Petra Heil², Katherine Leonoard³, Seth White⁴, Nander Wever³, Ben Lange¹, Stefan Hendricks¹, Mario Hoppmann¹, Ignatius Rigor⁵, Jenny Hutchings⁶, Hauke Flores¹

¹AWI ²University of Tasmania

⁶ University of Alaska









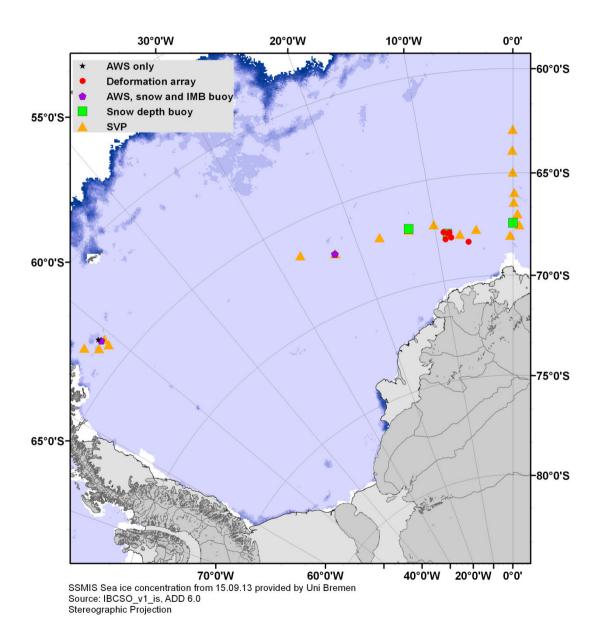




³ WSL Institute for Snow and Avalanche Research SLF

⁴ University of Colorado ⁵ University of Washington

Buoy deployments ANT-XXIX/6



ANT-XXIX/6 08.06.-12.08.13

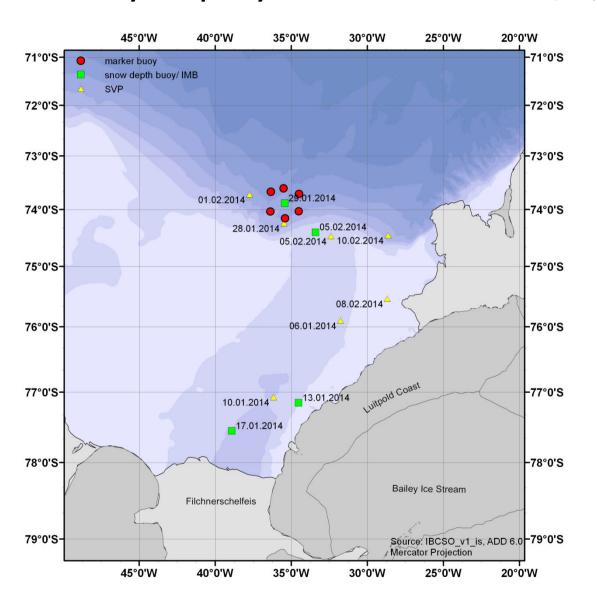
Cape Town – Punta Arenas Winter experiment

7 kinds of buoys deployed

36 buoys deployed (in total)

Group strength: 8-9

Buoy deployments ANT-XXIX/9, austral summer



ANT-XXIX/9 20.12.13.-05.03.14

Cape Town – Cape Town Summer expedition

7 kinds of buoys deployed

23 buoys deployed (in total)

Group strength: 3

Statistics

Deployment of 59 buoys

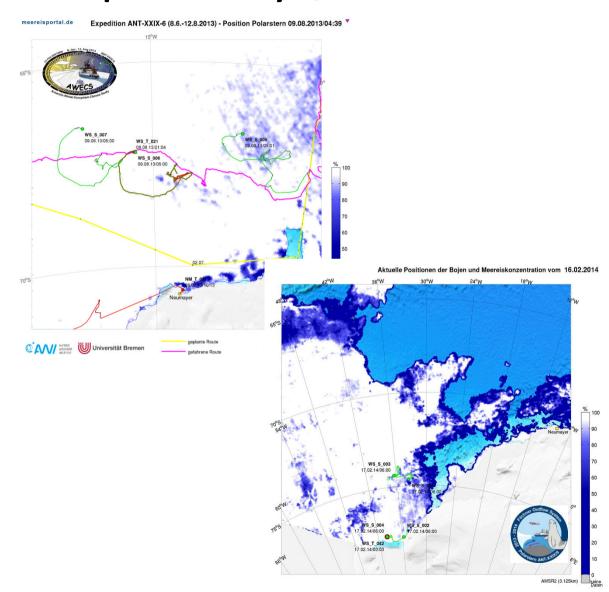
	SVPs	Snow depth buoy (AWI)	snow buoy (SLF)	IMBs	AWS	stress gauge buoy	drift buoys	ADCP	CTD buoy
ANT-									
29/6	19	3	2	3 (5)	3	1	5		
ANT-									
29/9	7	4		4			6	1	1
total	26	7	2	7 (9)	3	1	11	1	1













Buoy deployments: IMB buoys



ce

Mass

Balance

Aim:

track snow and ice thickness changes

Use thermistor string to sense position of snow/air, snow/ice, and ice/water interfaces

Buoys deployment: SVP buoys



Surface

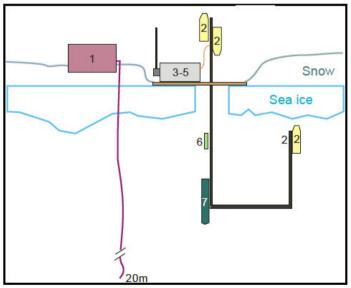
Velocity

Profiler

Aim:
track
deformation
and long-term
overall
movement of
sea ice in the
Weddell Sea

ABIPSO





- IMB thermistor chain = 25 m
- MetOcean CTD buoy (under-ice water salinity and temperature
- ADCP (water current velocity & direction + estimation of zooplankton vertical distribution)
- radiation (incoming irradiance + light transmission through sea ice
- => radiation station malfunctioned

Buoys deployment: drift buoys



"Deformation Array" to study the motion and deformation of a distinct area.

Center stations have:

ANT-XXIX/6

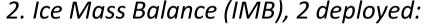
- 1 stress gauge buoy
- 1 set of Snow depth buoy+IMB

ANT-XXIX/9

- 1x ABiPSO (ADCP, CTD buoy, IMB)
- Snow depth buoy

Buoy combonations: AWS, IMB, snow buoy (ANT-XXIX/6)

- 1. Automatic Weather Station (AWS), 3 deployed:
- Met sensors: pressure, temperature, humidity, wind speed and direction, solar radiation
- Snow sensors: snow height, snow particle counters
- GPS position



- Tracks snow and ice thickness changes
- Use thermistor string to sense position of snow/air, snow/ice, and ice/water interfaces
- 3. Snow Height Buoy, 2 deployed
- Use ultrasonic sensor to measure change in height of snow surface





